#### Appendix A How to find locations in Eastern Europe?

I, Frank Stewner, would like to demonstrate with a few examples of my family how I would find with the present possibilities of the internet locations of my family.

In the 18<sup>th</sup> century, many members of the Stefner/Stewner family were living in the **Salzburg area**, **Austria** and migrated several times during the next 250 years: **Salzburg -> East-Prussia -> Poland -> Volhynia -> Russia -> Volhynia -> Poland -> Germany. Many moved from** 

Volhynia to Canada. I would like to find the following villages:

| Village                     | County       | State          | Country    | North  | East   | Page |
|-----------------------------|--------------|----------------|------------|--------|--------|------|
| St. Johann-Huttegg          | St. Johann,  | Salzburg,      | Austria    | 471430 | 131149 | 18   |
| Klein Degesen/Klein Lucken  |              |                |            |        |        |      |
| (Vyselki),                  | Nesterov,    | Kaliningrad,   | Russia     | 543148 | 222658 | 20   |
| Mariampol (Marijampole),    | Marijampole, | Marijampole,   | Lithuania  | 543300 | 232100 | 23   |
| Przasnysz,                  | Przasnysz,   | Mazowieckie,   | Poland     | 530110 | 205248 | 24   |
| Lipiny,                     | Ciechanow,   | Mazowieckie,   | Poland     | 524824 | 202446 | 26   |
| Makowitz (Makowice/         | Novograd-    |                |            |        |        |      |
| Makovytsi),                 | Volynskyi,   | Zhytomyr,      | Ukraine    | 503648 | 273300 | 28   |
| Samara (Kuybyshev),         | Samara,      | Samara,        | Russia     | 531400 | 501000 | 31   |
| Pawlodar (Pavlodar),        | Pavlodar,    | Pavlodar,      | Kazakhstan | 521656 | 765744 | 31   |
| Beschlejewka (Beshleyevka), | Chelyabinsk, | Chelyabinsk,   | Russia     | 541733 | 624956 | 31   |
| Orenburg,                   | Orenburg,    | Orenburg,      | Russia     | 514700 | 550600 | 33   |
| Toptscha (Topcza/Topcha),   | Korets,      | Rivne,         | Ukraine    | 504337 | 270313 | 33   |
| Neusalz (Nowa Sol),         | Nowa Sol,    | Lubuskie,      | Poland     | 514800 | 154300 | 33   |
| Posen (Poznan),             | Poznan,      | Wielkopolskie, | Poland     | 522426 | 165453 | 34   |

### 1. St. Johann-Huttegg in the Archdiocese of Salzburg, Austrian Empire

I discovered that 8 Stefner/Steffner-families were forced to migrate from the Salzburg area to East-Prussia. This occurred during 1731-32 and was imposed by the Prince-Archbishop of Salzburg Leopold Anton E. Freiherr von Firmian. He ordered the expulsion of those Lutherans who did not convert to Catholicism. I could not determine which was my family, therefore I am taking one of the persons found in the book "Gollub's East-Prussian Salzburger List" on page 365 as an example: "Steffner Jakob, 34, born in the jurisdiction of **St. Johann-Hutegg** on the **Auhof** settling **Klein Degesen** (=Paulischken), parish Stallupönen."

I try GOV (refer to page 17) <a href="http://gov.genealogy.net">http://gov.genealogy.net</a> and click on the left side on "Sprache auswählen" and change to the English language. I search for Hutegg and find nothing. Then I try Google and find out that the village is written Huttegg. I go directly to Google Earth and enter Huttegg and get three alternatives seen on the left. The first alternative is the one I am looking for.

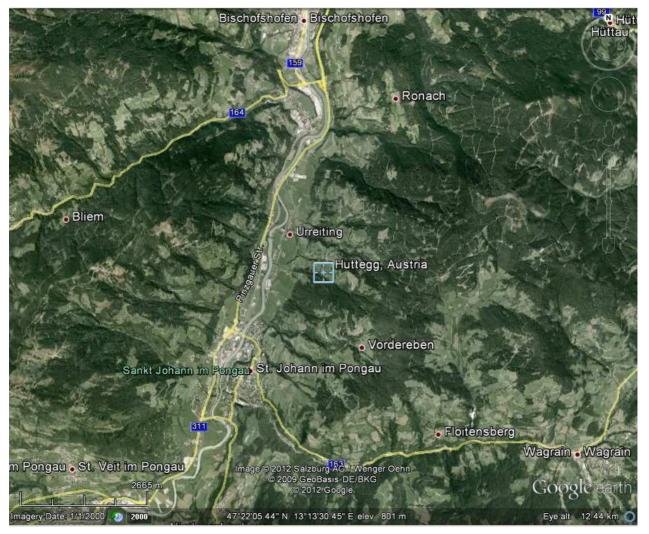


The line contains all the info I need to fill in the administrative units in Legacy. But I still need the coordinates.

I click on <u>5600 Huttegg, Sankt</u> <u>Johann im Pongau, Salzburg</u> <u>Austria</u>.



#### Standards for locations in family data 10.10.2013 Page 19 Appendix A



Google Earth shows the coordinates as 47°22'05" N and 13°13'30" E. I will have to enter in Legacy the coordinates 472205N and 131330E.

Note: In order to get English names of the county and the country you need to use the English language option. You can control/change the language by clicking on "Tools - Options - General -Language settings" (in German setting: "Tools - Optionen - Allgemein - Spracheinstellungen") and choose "English (US)". You can choose many other languages from Deutsch (German) to Русский (Russian) and Українька (Ukraine). Exception: Google Earth shows the villages always with the same transcription to English in case they use Roman letters!

Important: Google Earth shows the administrative levels in different colours:

The County (Bezirk): (on the map above: Sankt Johann im Pongau) green

The State (Bundesland): purple-white (you need to enlarge the map to see it)

The Country: vellow.

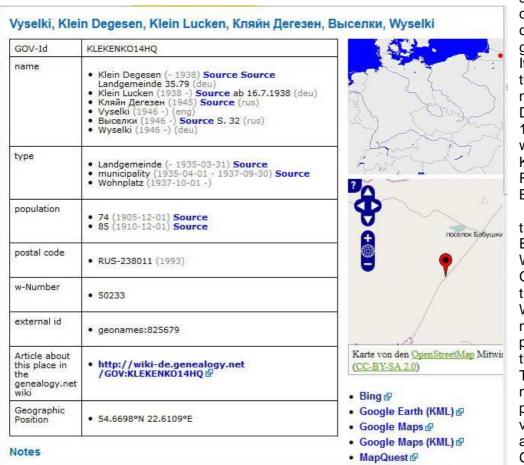
Huttegg is situated Northeast of St. Johann im Pongau, the capital of the county St. Johann im Pongau.

| Huttegg | , Sankt Johann im Pongau, | Salzburg, | Austria | 471430 N | 131149 E |
|---------|---------------------------|-----------|---------|----------|----------|

#### Standards for locations in family data 10.10.2013 Page 20 Appendix A

### 2. Klein Degesen in parish Stallupönen, a location in the province Ostpreussen of the German Empire

My possible ancestor migrated to the area of Gumbinnen (Gusev) in East-Prussia to the village Klein Degesen. I decide to use first GOV (choose the English language on the left side by clicking on "Sprache auswählen", do not use the translator of your browser) to find Klein Degesen, refer to chapter 6 page 17: http://gov.genealogy.net/ and enter Klein Degesen in the field "place name" and



submit. There is only one village; I click on it and am getting:

It tells me that the village was named Klein Degesen until 1938 and then was renamed to Kleinlucken. The Russian name is Выселкн which is

Vyselki transcribed into English and Wysselki in German (We transcribe to Wyselki!). It tells me about the population and the postal code. The red dot marks the position of that village and there are links to Bing, Google Earth,

Google Maps and MapQuest based on the coordinates shown as 54.6698°N 22.6109°E, a click on Google Earth gives the necessary coordinates: 54°40'31"N 22°36'40"E.





10.10.2013 Page 21

For villages east of the Oder-Neisse line **Kartenmeister** (see page 17) is a good alternative to **GOV** 

Both differ considerably in many aspects, I prefer Kartenmeister:



[English] [Deutsch] [Polska] [Dictionary] [Latin-German-English] [Lithuanian-G English]

[Historic Background] [Kolonist] [Measurements.] [Border Changes] [Listorial Fabric] [Miscellanea] [Database] [Entfernungsberechner - Distance Calculation [Umgebungssuche - Proximity Search] [Maps] [J.G.Knie]

| German Name                     | Klein Degesen  |
|---------------------------------|--|
| Alternate Name 1:               | Klein Degeßen  |
| Alternate Name 2:               | Klein Lucken   |
| Alternate Name 3:               | Paulischken < 1730   |
| Polish/Russian Name             | Vyselki  |
| Kreis/County                    | Stallupönen  |
| German Province                 | Ostpreussen  |
| Today's Province                | Kaliningrad Oblast   |
| Location                        | East 22°36' North 54°40'   |
| Google Map                      | Google Maps (Klein Degesen)  |
| Map Number                      | 16b  |
| Soviet Map                      | Soviet Map   |
| Location Description            | This village/town is located 5.0 km and 25 degrees from Ebenrode, which is known today as Nesterov                                       |
| Lutheran Parish                 | Stallupönen 1905   |
| Catholic Parish                 | Bilderweitschen 1905   |
| Standesamt/Civil<br>Registry    | Groß Wannagupchen 1905   |
| Gemeindelexikon/Town<br>Index   | 1-35-79  |
| Population By<br>Year/Einwohner | 1818: 48<br>1905: 74   |
| Remarks                         | Shows in 1785 11 Feuerstellen and is classified<br>as: Königlich Bauerdorf. In 1818 11 Feuerstellen<br>and is classified as: Melirt Dorf |

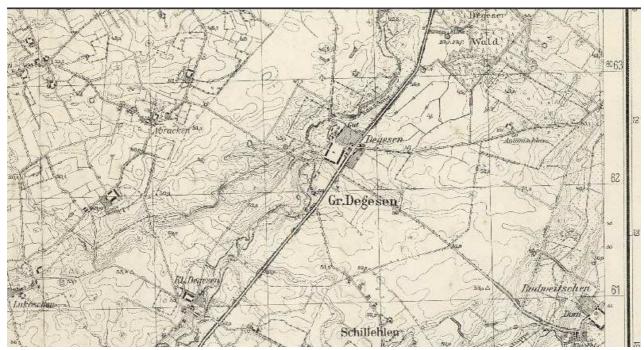
- Kartenmeister uses solely the county-structure of 1908. The structure of GOV is not consistent.
- Kartenmeister does not give the "Regierungsbezirke", which are confusing with GOV.
- Kartenmeister gives the village name valid until 1730 1730: Paulischken.
- Kartenmeister shows the two parishes, necessary for searches.
- Kartenmeisten gives the coordinates in degree and minutes, which is in most cases precise enough for finding the village.
- GOV is giving the cyrillic village name.
- GOV offers more links to maps, Kartenmeister only to Google maps.
- Kartenmeister offers a link to very good "Soviet Map" of 1993 (see next page).
- Both are not giving the name of the rayon (county) of today.

Therefore I search in Wikipedia and find Nesterov.

**Klein Degesen** is situated north east of Nesterov, the capital of the rayon Nesterov.

| Klein Degesen/Klein Lucken (Vyselki) | Nesterov, | Kaliningrad, | Russia | 544031 N | 223640 E |   |
|--------------------------------------|-----------|--------------|--------|----------|----------|---|
| (vysciki)                            |           |              |        |          |          | i |

10.10.2013 Page 22



1923 Meßtischblatt 1:25000 with Kl. (Klein) - and Gr. (Groß) Degesen



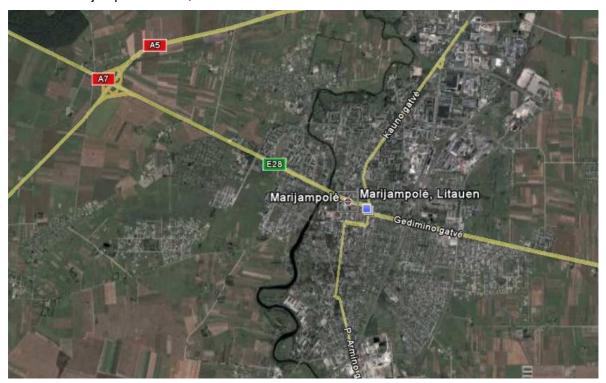
**1993 Soviet military map 1:50000**. Old Klein Degesen has disappeared completely and on the right side of the street there is now a big new building. Klein Degesen is one of the many villages in East-Prussia that have completely disappeared.

I could not find any link between the many Stefners living in East-Prussia and my 3 <sup>rd</sup> great-grandfather Jakob Stefner. One son of Jakob was born 1815 in **Marjanki, Poland** and another 1823 in **Mariampol, Poland**. There are 11 Marjanki mentioned with <a href="www.mapa.szukacz.pl">www.mapa.szukacz.pl</a> and I do not know which one is correct.

#### Standards for locations in family data 10.10.2013 Page 23 Appendix A

### 3. Mariampol, a location in Lithuania

When I enter Mariampol into Google Earth only Marijampole in Lithuania shows despite the fact that there are 8 Mariampol in Poland according to www.mapa.szukacz.pl. (Both GOV and Kartenmeister are not yet showing villages in Congress-Poland.) The biggest in Poland has 225 inhabitants whereas Marjampole has 70,700.



I enter Mariampol into the German Wikipedia and discover that Marijampole is the present-day name which is Mariampol in Polish.



10.10.2013 Page 24

The English Wikipedia gives information about the town Marijampole at the beginning of the 19<sup>th</sup> century: "Following the Partitions of Poland (1795) the town was briefly a part of Prussia. However, after the Napoleonic Wars (1815) it was restored to Kingdom of Poland." Thus my possible ancestor might have left East-Prussia towards the East and would still have stayed in Prussia (the area was named Neu-Ostpreussen = New East-Prussia).

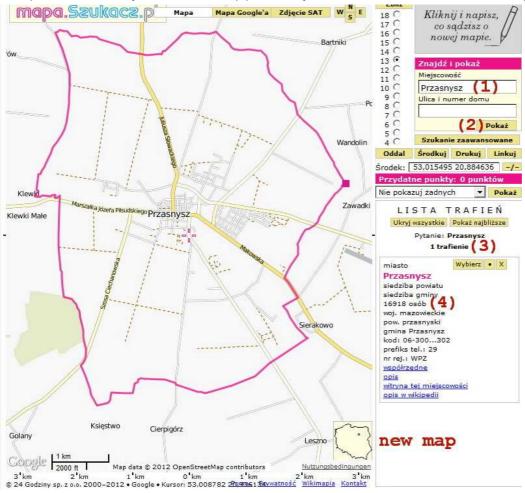
Mariampol must be named as, see page 13:

| Mariampol                |              |              |           |          |          |
|--------------------------|--------------|--------------|-----------|----------|----------|
| (Maryampol/Marijampole), | Marijampole, | Marijampole, | Lithuania | 543300 N | 232100 E |

#### 4. Lipiny, a location in Poland

I discovered that my grandfather Heinrich Stewner was born in 1877 in **Lipiny** and his birth was registered in the **Przasnysz** Lutheran church. How do I proceed to find Lipiny?

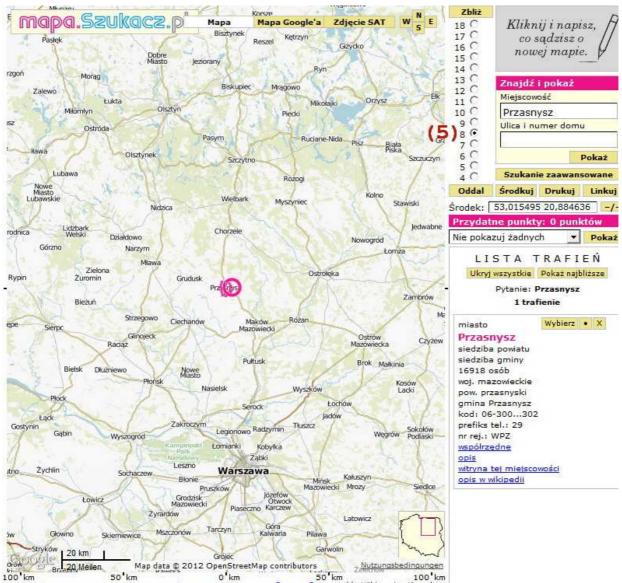
First I must find out where that parish is situated. I open <u>www.mapa.szukacz.pl</u> and enter Przasnysz in the field Miejscowosc (1) and click on Pokaz (2). A map of Przasnysz shows, as luckily (it is very rare!) there is the only one in Poland (3). Przasnysz has 16,918 osob = inhabitants (4).



I then **scale** with Zbliż (5) to 8 and get an overview where that village is situated in Poland.



10.10.2013 Page 25



Przasnysz is situated app. 70 km north of Warszawa, the capital of Poland and is only 30 km south of the state Warminsko-Mazurskie which in 1877 was a part of East-Prussia. We have seen that Stefners were living in East-Prussia before they migrated around 1800 south into Poland. The frontier between the two provinces is not drawn on the map. The village Olsztyn, some 70 km north of Przasnysz, was formerly Allenstein, a county capital in East-Prussia.

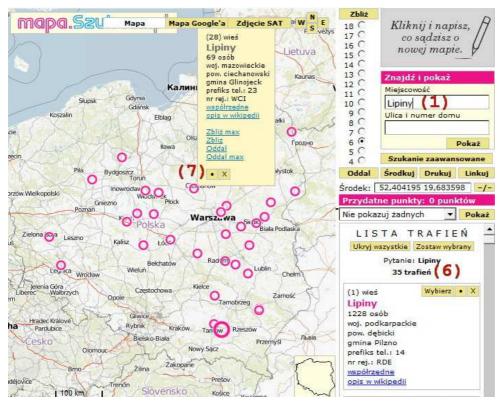
#### There is more information given on Przasnysz:

Przasnysz is the capital of the pow.=powiat (county) przasznyski and belongs to the woj. = wojewodztwo (state) mazowieckie. (**Note:** we will always omit the polish special ending for the county and write instead the village name **Przasnysz** and also write the state name with capital letters as **Mazowieckie**.)

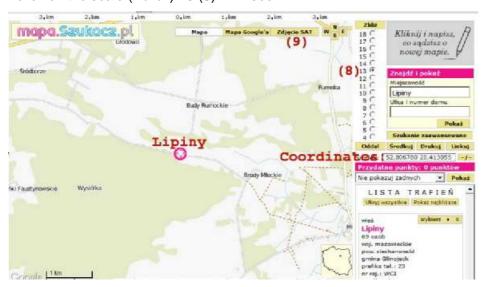
Przasnysz has the tel. code 0-29 and the postal code 06-300 ... 302.



Next I enter Lipiny in (1). The "6 map" shows 35 red circles as there are 35 villages by the name Lipiny in Poland (6). They are listed one after the other on the right side sorted according to the number of inhabitants (osob). There is only one near Przasnysz and when I move the mouse to that red circle a yellow window opens and shows the number of inhabitants for that location together with the gmina (municipality).



Next I click on the dot in the rectangle (7) which will show only the Lipiny near Przasnysz and when I click on the scale (Zblicz) 13 (8) I will see:





#### Standards for locations in family data 10.10.2013 Page 27 Appendix A

The coordinates are given in Europe as N 52,806728 E 20,412884 which is the same as the North American N 52.806728 E 20.412884. The state is Mazowieckie and the county is Ciechanow. When you double-click inside the red circle another window opens:

#### Współrzędne geograficzne

| N          | E           |   |
|------------|-------------|---|
| 52,806832  | 20,412283   | w stopniach i ułamkach stopni                         |
| 52 48,410  | 20 24,737   | w stopniach, minutach i ułamkach minut                |
| 52 48 24,6 | 20 24 44,2  | w stopniach, minutach, sekundach i ułamkach sekund    |
| 52,806833  | 2 20,412283 | w stopniach i ułamkach stopni, oddzielone tabulatorem |

That shows the coordinates also as 52° 48′ 24.6" N and 20° 24′ 44.2" E or for Legacy 524824 N and 202444 E.

Whenever I click on "Zdjecie SAT" (9) I will get the map with Google Earth and when I then click on "Mapa" the normal map will show again.



The location is to be named:

| piny, Ciechanow, Mazowieckie, Poland 524 | 24824 N 202446 E |
|--|------------------|
|--|------------------|



10.10.2013 Page 28

And that I saw in reality in 2006, which is very similar those areas in Volhynia where my grandfather later lived.



#### 4. Makowitz, a location in Volhynia

**GOV** :: The Historic Gazeteer

My grandfather, his parents, his grandparents, a brother and a sister migrated around 1882 to Volhynia. As his father, he also became a teacher—cantor and in 1906 married my grandmother Ida Brokop. Ida was born in 1882 in **Makowitz** according to my Ahnenpass (it is a Nazi invention with a 4 level pedigree to supposedly prove my being an Aryan and it is a good source of information). Another recorded name is **Makowetz** in the St. Petersburg birth file and it is said that the village is near Nowograd-Wolhynsk. The Brokop family was among the first settlers in Volhynia.

The **best source for Volhynia** is GOV <a href="http://gov.genealogy.net/">http://gov.genealogy.net/</a>. I select the English language and

| name  | type 🖕       | Übergeordnete Objekte  |
|---|--------------|--|
| Mackfitz, Makowice                            | Ort          | Regenwalde, Stettin, Pommern, Preußen, Norddeutscher Bund                      |
| Makowicze, Маковичи, Маковичі,<br>Makowitschi | village      | Rajon Turijsk, Oblast Wolhynien (Luzk), Ukraine                                |
| Makowiczki, Mackewitz                         | Ort          | Regenwalde, Stettin, Pommern, Preußen, Norddeutscher<br>Bund                   |
| Makowiska, Mackfitzer Feld                    | Ort          | Plathe, Regenwalde, Stettin, Pommern, Preußen,<br>Norddeutscher Bund           |
| Makowiski                                     | parish       | Plock, EvAugsb. Konsistorium Warschau  |
| Makowiski                                     | church       | Makowiski, Plock, EvAugsb. Konsistorium Warschau                               |
| Makowizy, Маковицы, Makowice,<br>Маковиці     | village 🜟    | Rajon Nowograd-Wolynsk, Oblast Shitomir, Ukraine                               |
| Mogwitz, Breitenfeld O. S.,<br>Makowice       | municipality | Grottkau, Oppeln, Schlesien, Preußen, Norddeutscher<br>Bund                    |
| Mogwitz, Breitenfeld O. S.,<br>Makowice       | Ort          | Breitenfeld O. S., Grottkau, Oppeln, Schlesien, Preußen,<br>Norddeutscher Bund |
| Schwenkfeld, Makowice                         | Ort          | Schweidnitz, Breslau, Niederschlesien, Preußen,<br>Norddeutscher Bund          |

alternately both names and .. find nothing! I then "Makowi". enter One village lies in Ukraine in the Oblast Shitomir and the Rajon Nowograd-Wolynsk. That must be the right one! The Oblast and Rayon show transcriptions into German but we need the English ones according to the guideline.



#### Standards for locations in family data 10.10.2013 Page 29 Appendix A

#### Makowizy, Маковицы, Makowice, Маковиці

| GOV-Id   | MAKIZYKO30SO  |
|--|---|
| name   | Makowizy (deu)     Mаковицы (rus)     Makowice (pol)     Mаковиці (ukr) |
| type   | • village   |
| postal code  | • UA-11701 (1991 -) Source  |
| Article about<br>this place in<br>the<br>genealogy.net<br>wiki | • http://wiki-de.genealogy.net<br>/GOV:MAKIZYKO30SO ਫ਼ੈ                 |
| Geographic<br>Position   | • 50.608°N 27.55°E  |

Karte von den OpenStreetMap

(CC-BY-SA 2.0)

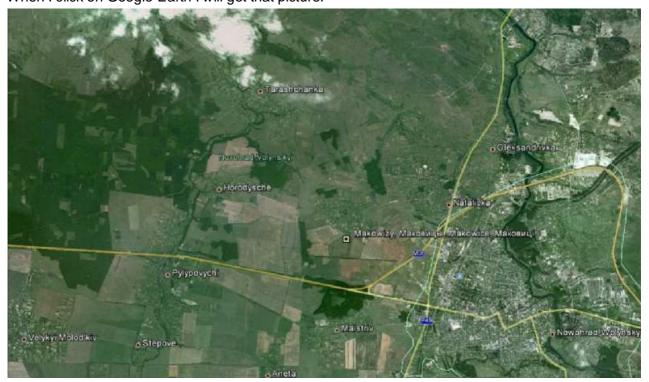
A click on the four names at left is giving nearly everything I need:

Village name: 1st the German **Makowizy**, 2<sup>nd</sup> the Russian in Cyrillic, 3<sup>rd</sup> the Polish and 4<sup>th</sup> Makowice Ukrainian name in Cyrillic. The 1st is the German transcription of the Russian name. According to the guideline I need the English transcription of the Ukrainian name which I find with the help of Appendix B as Makovytsi. But as the Germans were using Makowitz it will be the first part of the village name. -

Google Earth is best for coordinates, boundaries, county- and state names, especially east of Poland.

#### Superordinate objects

When I click on Google-Earth I will get that picture:



The county (raion) is given in green colour as Novohrad-Volynskyi raion. The county is thus Novohrad-Volynskyi. When I click on the - sign on the right of the map the Zhytomyr oblast will

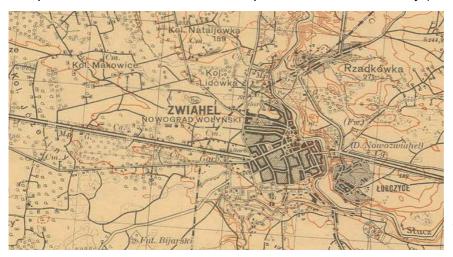


#### Standards for locations in family data 10.10.2013 Page 30 Appendix A

appear. Thus Google Earth helps me to find administrative levels. Note: it is important to opt for the English (US) language in order to see all levels in English.

I pointed the mouse hand at the end of the arrow in the middle of the village and at the bottom of the map the coordinates show as 50° 36' 47.50" N 27° 33' 00.39" which will give the Legacy coordinates 503648 N 273300 E.

A clip of the 1930 Polish 1:100.000 map also shows the cemetery (Cm.) of Kol. Makowice.



The location is to be named:

| Makowitz (Makowice | Novohrad-Volynskyi, | 7hytomyr     | Ilkraina | 502649 N | 272200 E |
|--------------------|---------------------|--------------|----------|----------|----------|
| /Makovytsi),       | Novomad-volynskyi,  | Zilytolliyi, | Okraine  | 303046 N | 2/3300 E |



In 2006 I drove on the motorway M-06 NW of Novohrad-Volynskyi travelling west to Rivne and passed the rather large street-sign for that small village displaying: "Makovytsi 2 km". The village sign at the edge of that village was much smaller.

SGGEE shows a gazetteer of Volhynian villages on the homepage (refer to Chapter 7, page 16). A search there for all villages starting with "Makow" gives the following result:

| SGGEE location according to the guideline                            | North  | East                |
|--|--------|---------------------|
| Makow (-/lost), Lokachi, Volyn, Ukraine                              | 505050 | 245320              |
| Makowitz (Makowice/Makovytsi), Novohrad-Volynskyi, Zhytomyr, Ukraine | 503648 | <mark>273300</mark> |
| Makowiece (Makowszcze/lost), Kovel, Volyn, Ukraine                   | 511050 | 245710              |

It is now easy to copy the location and paste it into Legacy.



#### Standards for locations in family data 10.10.2013 Page 31 Appendix A

#### 5. Beschlejewka, Russia

After the marriage of my grandparents 5 children were born: my father Ernst 1907, Reinhard 1908, Erna 1910, Margarete 1912 and Robert 1913. In 1914 the family was forced into exile in East-Russia. My grandfather was taken hostage by the Russians and my grandmother and her 5 children moved East by horse drawn cart, train and boat. Robert died and was buried in Samara.

| Samara/Kuybyshev (Samara), | Samara, | Samara, | Russia | 531400 N | 501000 E |
|----------------------------|---------|---------|--------|----------|----------|
|----------------------------|---------|---------|--------|----------|----------|

Finally they reached Beschlejewka 60 km away from Troitzk as my father wrote later in his diary. Until recently I was unable to find that village. Then Ludmilla, my 3 rd cousin once removed, helped me. Ludmilla is a member of the large Biberdorf family of which a part was unlucky because they lived in East-Volhynia and were deported by the Soviets before WW II to the East. Her grandfather Ewald Biberdorf died 1988 in

| Pawlodar (Pavlodar) | Pavlodar, | Pavlodar, | Kazakhstan | 521656 N | 765744 E |  |
|---------------------|-----------|-----------|------------|----------|----------|--|
|---------------------|-----------|-----------|------------|----------|----------|--|

I told Ludmilla, who now also lives in Hamburg, about Beschlejewka and a day later I received an email from her: "Dein Beschleevka (Бешлеевка) existiert sich immer noch! In der Nähe von Troitsk (Троицк) 54° 18' Nord, 62° 50' Ost; übrigens, mein Vater erzählte mir, dass in Troitsk die größten militärischen Übungsplätze liegen, auch für die Nuklearen Waffen ... er war da auch mal ..."

She gave me the right name and told me that near Troitsk are the largest military training camps, also with nuclear weapons, and her father was also there some time ago...

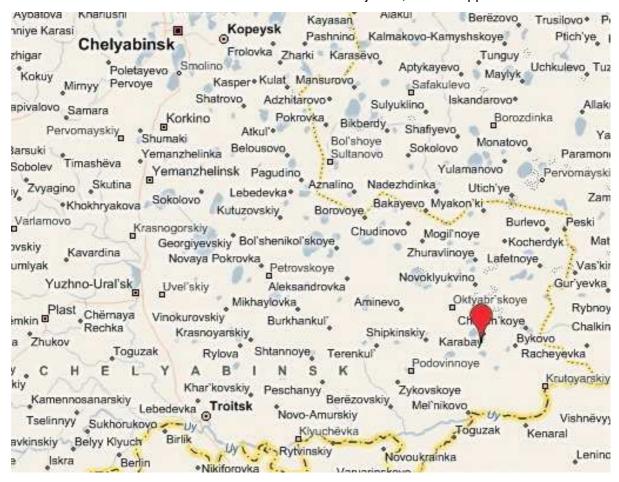
I entered the coordinates into Google Earth and Beshleevka shows:





10.10.2013 Page 32

I entered the coordinates into Legacy for the birthplace of the next two children of my grandparents (Erhard and Wanda) and the Bing map shows a distance of 85 km to Troitsk. The Cyrillic Бешлеевка is to be transcribed into German as Beschlejewka, refer to Appendix B.



Ludmilla found that village by speaking the name shown in our family records aloud and then spelling it in Russian accordingly.

I found out that this method is also a good tool for German village names found in Polish church books. But one needs a pretty good gasp of the language for that method of finding location names. Google Earth did not transcribe according the rules mentioned in Appendix B.

| Beschlejewka   |   | Chalyahinak  | Bussis | 541722 N | 624956 E |
|----------------|---|--------------|--------|----------|----------|
| (Beshleyevka), | , | Chelyabinsk, | Russia | 541733 N | 624936 E |

In 1917 my grandfather moved to Orenburg, Russia, where he worked as a teacher.

|  | Orenburg, | , | Orenburg, | Russia | 514700 N | 550600 E |
|--|-----------|---|-----------|--------|----------|----------|
|--|-----------|---|-----------|--------|----------|----------|

#### Standards for locations in family data 10.10.2013 Page 33 Appendix A

#### 6. Toptscha, Ukraine

Around 1918 the family returned to Volhynia and he got work as teacher-cantor in Toptscha.

| Toptscha (Topcza/Topcha),           | Korets. | Rivne. | Ukraine | 504337 N | 270313 E |
|-------------------------------------|---------|--------|---------|----------|----------|
| · •   •   •   •   •   •   •   •   • | ,       | ,      | •       | 00.00    |          |



That is the view from the East along the main road in that Colony Toptscha. The green bushes are forming a rectangle of the cemetery which I could easily locate with Google Earth. There is still a Ukrainian village Topcha south of the little river.

#### 7. Neusalz an der Oder, German Empire



Around 1922 my father crossed the frontier to the German Empire and went to the preparating seminar in Neusalz an der Oder together with other boys of the village.

Refer to the chronicle of Dr. Herbert Henke published in the SGGEE Journal Sep 2003 page 25.

All necessary information I find with the English Wikipedia.

And then my father went to the Gymnasium in Bielitz, today a part of Bielsko-Biala.



10.10.2013 Page 34

#### 8. Posen (Poznan) is my birthplace

After finishing the teacher seminar in Bielitz my father did not return to Volhynia but went to Posen (Poznan), since 1921 in Poland. He married nearby and I was born there February 1939.

Posen (Poznan) is a good example to show the many possible location names according to the time of the event. Somebody was born in the year:

1790 in Poznan, province Wielkopolskie of the Kingdom of Poland.

1800 in Posen, province Suedpreussen of the Kingdom of Prussia.

1810 in Poznan, départment Poznan of the Duchy of Warsaw.

1850 in Posen, province Posen of the Kingdom of Prussia.

**1909** in near Posen, province Posen of the **German Empire**. My mother mearby

1939 in Poznan, province Poznan of Poland.Myself1940 in Posen, province Warthegau of the "Third Reich".My sister

1960 in Poznan, province Poznan of Poland.

**1998** in Poznan, province Wielkopolskie of **Poland**. Valid until today.

I wanted to demonstrate with that list that in 210 years there were 8 big changes in naming the location of Posen (Poznan). There were more changes at the level of the Provinces/Wojewodztwo and Counties/Powiats for smaller villages. I might come up with up to 20 changes for one village in 200 years, on average 1 in every 20 years.

According to the rules of Chapter 5.1.2. and 5.5. I have to name my birthplace as:

| Poznan, | Poznan, | Wielkopolskie, | Poland | 522426 N | 165453 E |
|---------|---------|----------------|--------|----------|----------|
|         |         |                |        |          |          |

We have produced this **guideline for the 43.000 locations in the MPD** and for those villages that will be added in the future. Some 8,400 have very poor information, mainly the village name. If only a village name is known without some general idea where it is located, as in the case of the village Marjanki (refer to page 22), where there are 11 alternatives in Poland, it will be most difficult to find the correct village. Poland and also Volhynia are exceptional in high numbers of alternatives, reaching often over 50. Only in some cases have we been able to find what we believe is the correct village by looking at surrounding persons and their locations plus other detective methods.

Thus be aware that locations can usually only be found when you have sufficient information about them and therefore we ask that you to help us and others who use your data by listing as much information as you know about your locations in case you were unable to find the village, so that we or others may find it.

We hope that you gained a better understanding as to why we need standardization and that the naming of locations in Eastern Europe is not at all easy.

We hope also that you understand as a result of reading the appendix, that although finding the locations of villages can be challenging, once you find that location, the records of your ancestors will mean much more to you, since you will be able to see what is now in the area where they lived, and you can also visit that place.

Frank Stewner, living in

| Hamburg-St. Georg, Hamburg, Hamburg, Germany 533321 N 100108 E |
|--|
|--|



#### **Appendix B Transcription of Cyrillic**

There exist numerous ways of transcribing the Russian and Ukraine Cyrillic into English and German. We adopted the tables of GOV used for their transcription of present-day russian and ukraine villages in Volhynia and East-Prussia. In the notes we remark that Google Earth is describing in few cases not the same way as we propose. Thus you will not be able see with Google Earth exactly the same village names as in the SGGEE Gazetteers. On next page is a 1983 transcription table which includes handwritten and old letters. It differs from the lists we propose and is not unambiguous.

| Tra                       | nscription of Russ  | ian Cyrillic         | Transcription of Ukraine Cyrillic  |                       |  |  |  |
|---------------------------|---|----------------------|--|-----------------------|--|--|--|
| Russian                   | German transcr.   | English transcr.     | Ukrainian  | English transcription |  |  |  |
| A a                       | A a   | A a                  | A a  | A a                   |  |  |  |
| Ьь                        | Вb  | Вb                   | Бб   | ВЬ                    |  |  |  |
| Вв                        | W w   | V v                  | Вв   | V v                   |  |  |  |
| Гг                        | G g   | G g                  | Γг   | H h                   |  |  |  |
|                           |   |                      | ľг   | G g                   |  |  |  |
| Дд                        | D d   | D d                  | Дд   | D d                   |  |  |  |
| Εe                        | E e, je <sup>1</sup>  | E e, ye <sup>1</sup> | Ее   | Εe                    |  |  |  |
| Ëë                        | Jo jo, o <sup>2</sup>   | Ye e                 | $\epsilon$   | Ye ie                 |  |  |  |
| жж                        | Sh sh   | Zh zh                | жж   | Zh zh                 |  |  |  |
| 3 3                       | S s   | Ζz                   | 3 3  | Ζz                    |  |  |  |
| Ии                        | Ιi  | Ιi                   | Ии   | Υy                    |  |  |  |
|                           |   |                      | Ιi   | Ιi                    |  |  |  |
|                           |   |                      | Ϊï   | Yii                   |  |  |  |
| Йй                        | J j <sup>3</sup>  | Yу                   | Йй   | Y i <sup>1</sup>      |  |  |  |
| Кк                        | K k   | K k                  | Кк   | Κk                    |  |  |  |
| Лл                        | Ll  | L1                   | Лл   | Ll                    |  |  |  |
| Мм                        | M m   | M m                  | Мм   | M m                   |  |  |  |
| Нн                        | N n   | Nn                   | Нн   | N n                   |  |  |  |
| O o                       | Оо  | Оо                   | Оо   | Оо                    |  |  |  |
| Πп                        | Pр  | Pр                   | Πп   | Рp                    |  |  |  |
| Pр                        | Rr  | Rr                   | Pр   | Rr                    |  |  |  |
| Сc                        | S s   | S s                  | Сс   | S s                   |  |  |  |
| Тт                        | T t   | T t                  | Тт   | T t                   |  |  |  |
| Уу                        | U u   | U u                  | Уу   | U u                   |  |  |  |
| Φф                        | F f   | F f                  | Фф   | Ff                    |  |  |  |
| Хx                        | Ch ch   | Kh kh                | Хx   | Kh kh                 |  |  |  |
| Цц                        | Ζz  | Ts ts                | Цц   | Ts ts                 |  |  |  |
| Чч                        | Tsch tsch   | Ch ch                | Ч ч  | Ch ch                 |  |  |  |
| Шш                        | Sch sch   | Sh sh                | Шш   | Sh sh                 |  |  |  |
| Щщ                        | Schtsch schtsch   | Shch shch            | Щщ   | Sheh sheh             |  |  |  |
| Ъъ                        |   |                      |  |                       |  |  |  |
| Ыы                        | Yу  | Yу                   |  |                       |  |  |  |
| Ьь                        |   |                      | Ь  | - , j <sup>2</sup>    |  |  |  |
| Юю                        | Ju ju   | Yu yu                | Юю   | Yu iu <sup>3</sup>    |  |  |  |
| я R                       | Ja ja   | Ya ya                | я R  | Ya ia <sup>4</sup>    |  |  |  |
| But o aft<br>3. After и a | vels<br>wels and at the beginnir<br>er ж, ч, ш, щ.<br>nd ы: nothing. At the en<br>vowels and between co | nd of a word: й->i.  | Apostrophe and soft sign are omitted.  1. After u: nothing.  2. Before o; Google Earth: 'o  3. Google Earth: Yu yu  4. Google Earth: Ya ya |                       |  |  |  |

и or ы and before consonant: ->j.

Yellow mark differences

07.08.2013 Page 36

### The Russian Alphabet (with English, Polish, and German Equivalents)

| Priz<br>Rus   |                  | Hendwritten<br>Russian | English       | Polish             | German     |   | nted<br>sian | Handwritten<br>Russian                            | English      | Polish           | German   |  |
|---|------------------|------------------------|---------------|--------------------|------------|---|--------------|---|--------------|------------------|----------|--|
| A   | a                | Aa                     | а             | А                  | а          | У   | y            | yy  | u            | u,ó              | u        |  |
| В   | б                | T 5                    | b             | b                  | b          | Φ   | Φ            | \$ cfs  | f            | f                | f        |  |
| В   | В                | B &                    | V             | w                  | w,v        | X   | X            | Xx,f  | kh           | ch               | ch       |  |
| r   | Г                | Tz                     | g(h)          | g(h)               | g(h)       | Ц   | ц            | U sy  | ts           | С                | z,tz     |  |
| <ul> <li>Used for h in non-Russian words, pronounced as v in the<br/>genitive ending TO.</li> </ul> |                  |                        |               |                    |            | Ч   | ţ            | 2 2   | ch           | cz               | tach     |  |
| Д   | Д                | D2,4                   | d             | d                  | d          | Ш   | Щ            | UL su   | sh           | BZ               | ach      |  |
| E   | e                | E &                    | ye,e          | ie,je,e            | je,e       | Щ   | Щ            | Uf ry   | shch         | SZCZ             | schtsch  |  |
|   | nound<br>ifter l | ed as ye (Pol./0       | Ger. as je) î | nitially, aft      | er vowels, | Ъ   | ъ            | 8   | 7            | no<br>equivalent | э        |  |
| Ж<br>• Рој  |                  | H NC NC                |               | ż,rz<br>an as PЖ . | zh,sh      | <ul> <li>Has no sound, indicates that the previous consonant is<br/>"hard"; represented in English as". Prior to the 1918 spelling<br/>reforms 5 was used at the end of all words ending in a con-<br/>sonant unless the consonant was "soft".</li> </ul> |              |   |              |                  |          |  |
| 3   | 3                | 3.3,3                  | z             | 2                  | 2,8        | Ы   | Ы            | El 20   | у            | у                | у        |  |
| И   | И                | U re                   | i             | i                  | i          | Ь   | Ъ            | 6 6   | í:           | no<br>equivalent | ¥. *     |  |
| • Ger   | man e            | u is usually writ      | ten in Russ   | ian as eA .        |            | <ul> <li>Has no sound, indicates that the previous consonant is<br/>"soft"; represented in English as '.</li> </ul>   |              |   |              |                  |          |  |
| I_  | i                | Fi                     | i             | i                  | i          | Ť   | <u>ኔ</u>     | £,36 16   | ye           | ie,je            | je       |  |
|   |                  | r was eliminated       | m the 1918    |                    |            | • Th  | io lette     | r was eliminated                                  | in the 1918  | spelling ret     | forms.   |  |
| Й   | й                | U ŭ                    | У             | j                  | į.         | Э   | Э            | 9 19  | e            | e                | e        |  |
| K   | ĸ                | K K                    | k             | k .                | k          | Ю   | ю            | 90 10   | yu           | ju.jó            | ju       |  |
| I   | Л                | Ol s                   | 1             | <u> </u>           | 1          | Я   | я            | St A  | ya           | ja               | ja       |  |
| M   | М                | Mesu                   | m             | m.                 | m.         | -   |              | •   | £43.         | 6 s.b.           | f.L      |  |
| H   | Н                | H. n                   | n             | a                  | n          |   |              | ords of Greek ori                                 |              |                  |          |  |
| 0   | 0                | 00                     | o             | 0                  | 0          |   |              | nounced and rep<br>r was eliminated               |              |                  |          |  |
| Π   | Π                | T6 n                   | p             | р                  | р          | V   | v            | 9 2   | у            | у                | у        |  |
| P   | p                | Pp                     | r             | r                  | r          |   |              | words of Greek                                    |              |                  |          |  |
| C.  | c                | Cc                     | s             | В                  | 8          | ted i   | n Engl       | )replaced by H a<br>ish as y,<br>r was eliminated |              | <del></del>      |          |  |
| T   | Т                | Mmg                    | t             | t                  | t          |   | TO JETTE     | . Her thining                                     | III MIC 1910 | obennik ter      | V+ 1110- |  |

Research Outine Series C. No. 304

Copyright 1983 The Genealogical Library of The Church of Jesus Christ of Latter-day Saints